





Identifier NA125C/443

Land Registration District North Auckland

Date Issued 14 September 2001

Prior References

NA117C/588 NA1390/91 NA713/204

Estate Fee Simple

Area 64.9045 hectares more or less

Legal Description Lot 3 Deposited Plan 196479 and Section 3

Survey Office Plan 41485

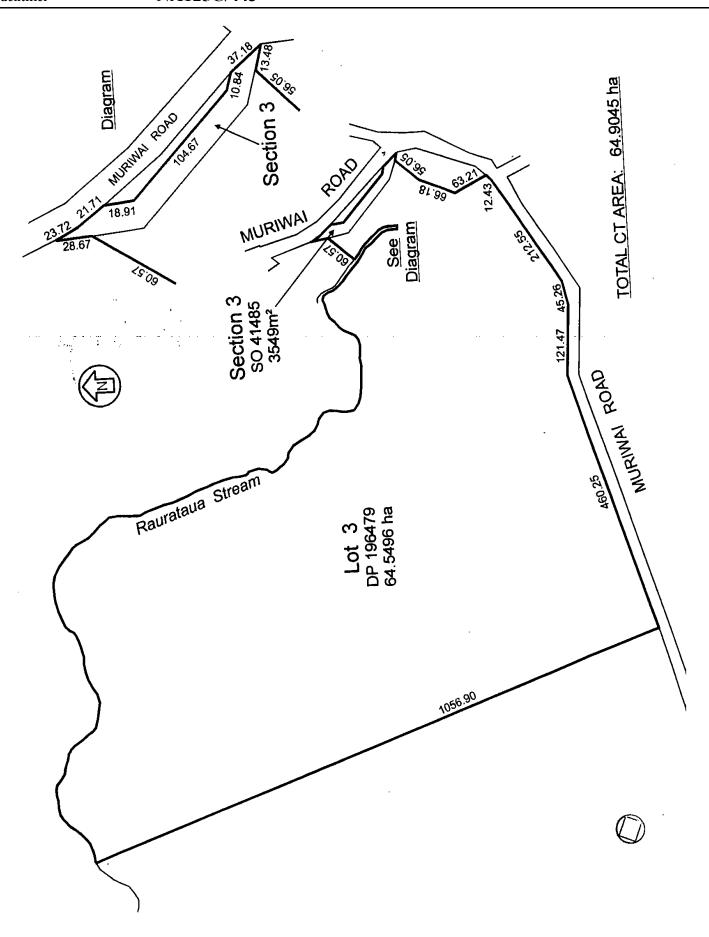
Registered Owners

The Bears Home Company Limited

Interests

Fencing Agreement in Transfer 17719 (affects part formerly CT NA1390/91)

D640531.2 Consent Notice pursuant to Section 221(1) Resource Management Act 1991 - 14.9.2001 at 3.06 pm





Search Copy



Identifier NA117B/168

Land Registration District North Auckland

Date Issued 30 June 1998

Prior References NA102A/468

Estate Fee Simple

Area 143.9175 hectares more or less
Legal Description Lot 1 Deposited Plan 187057

Registered Owners

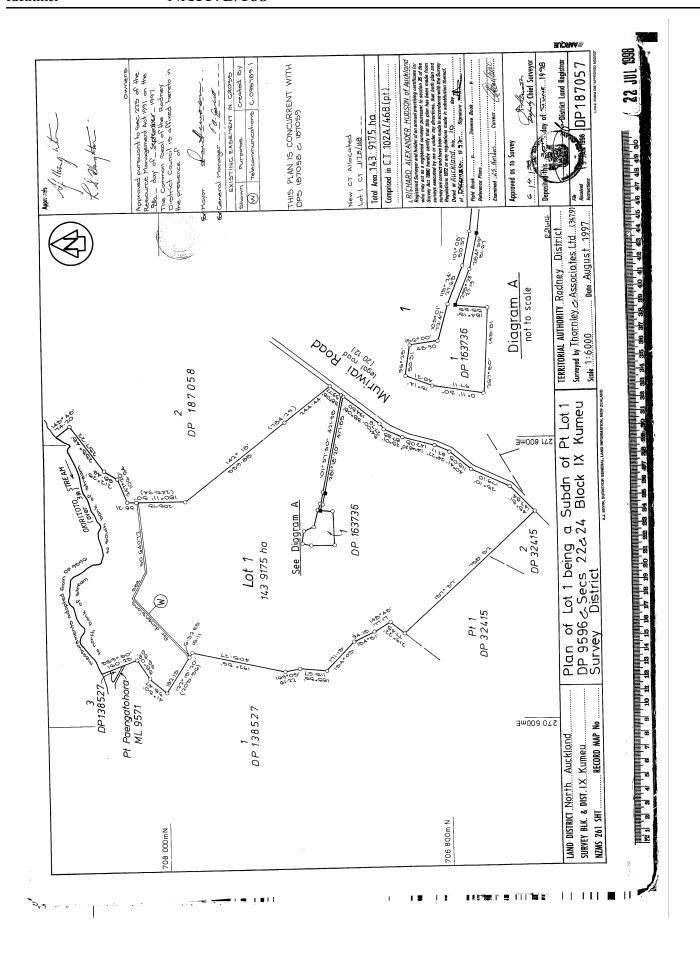
The Bears Home Company Limited

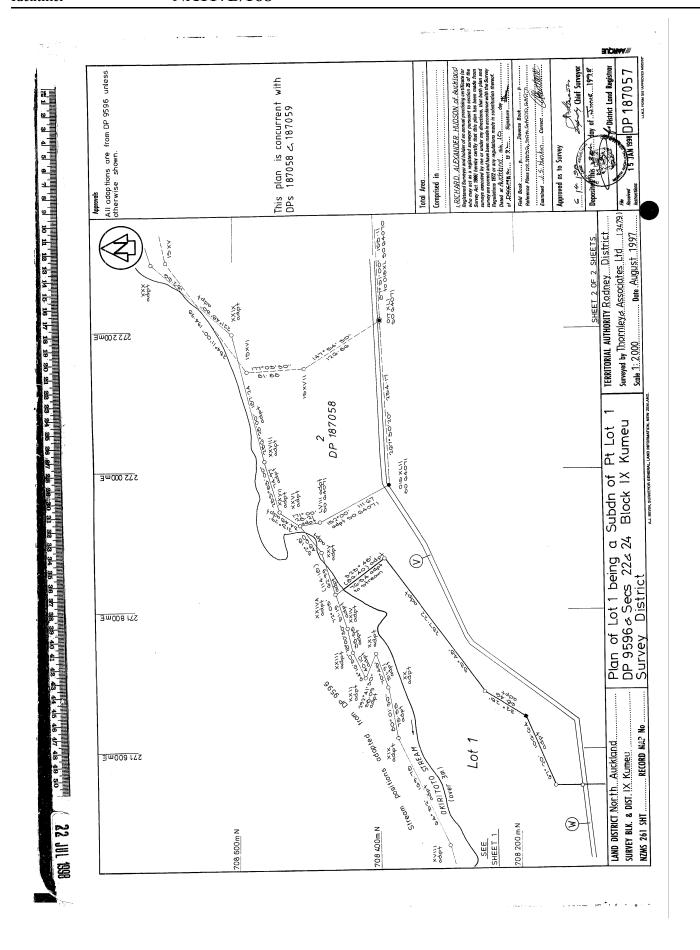
Interests

Subject to Section 8 Coal Mines Amendment Act 1950 (affects part formerly Sections 22 and 24 Block IX Kumeu Survey District)

Appurtenant hereto is a right of way specified in Easement Certificate C894496.5 - 11.9.1995 at 3.21 pm (affects part formerly part Lot 1 DP 9596)

The easements specified in Easement Certificate C894496.5 are subject to Section 243 (a) Resource Management Act 1991 D286919.9 Consent Notice pursuant to Section 221(1) Resource Management Act 1991 - 30.6.1998 at 1.02 pm







Search Copy



Identifier NA117B/171

Land Registration District North Auckland

Date Issued 30 June 1998

Prior References NA1150/36

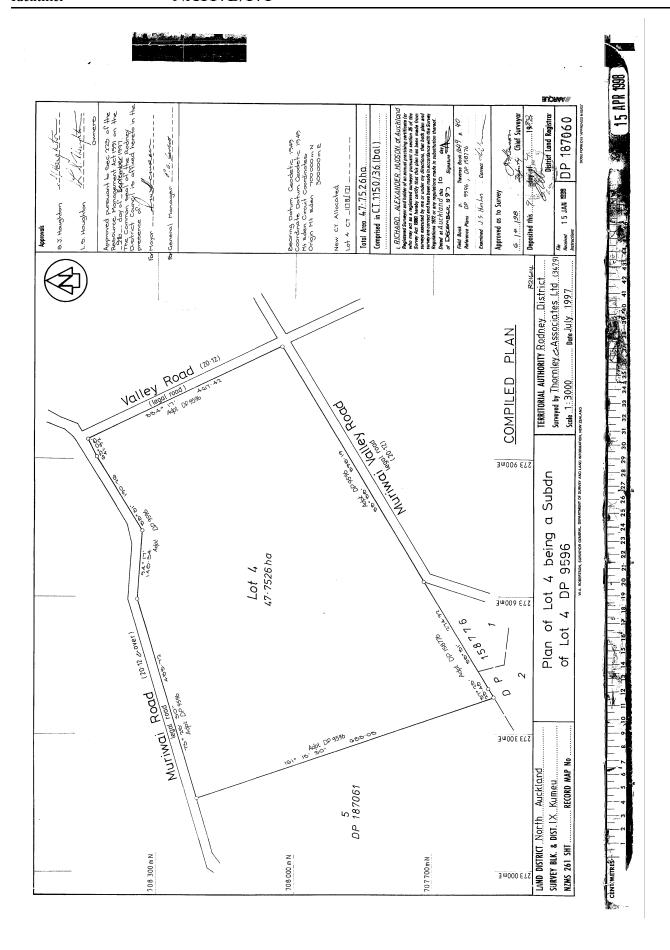
Estate Fee Simple

Area 47.7526 hectares more or less
Legal Description Lot 4 Deposited Plan 187060

Registered Owners

The Bears Home Company Limited

Interests





Search Copy



Identifier NA117B/172

Land Registration District North Auckland

Date Issued 30 June 1998

Prior References NA102A/468

Estate Fee Simple

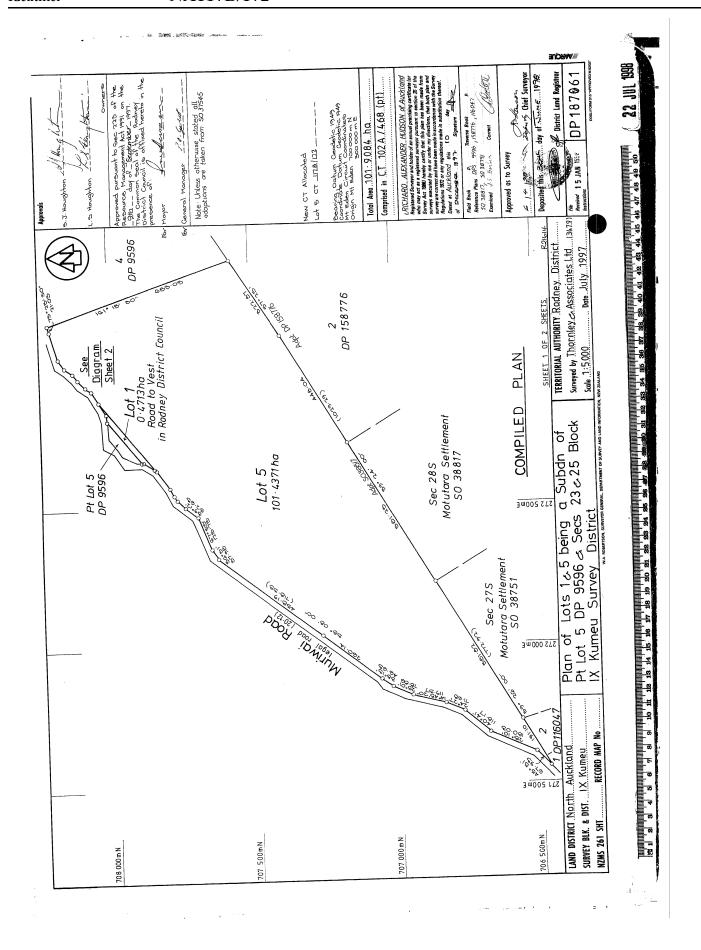
Area 101.4371 hectares more or less
Legal Description Lot 5 Deposited Plan 187061

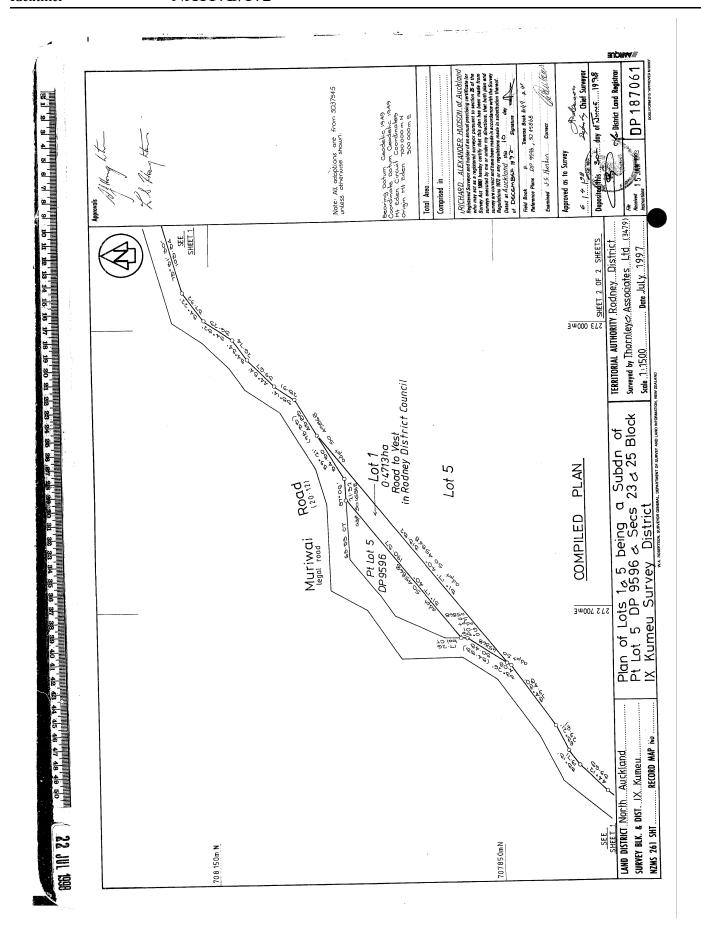
Registered Owners

The Bears Home Company Limited

Interests

Subject to Section 8 Coal Mines Amendment Act 1950 (affects part formerly sections 23 and 25 Block IX Kumeu Survey District)







Search Copy



Identifier NA125C/441

Land Registration District North Auckland

Date Issued 24 March 2000

Prior References NA117B/169

Estate Fee Simple

Area 5.4989 hectares more or less
Legal Description Lot 1 Deposited Plan 196478

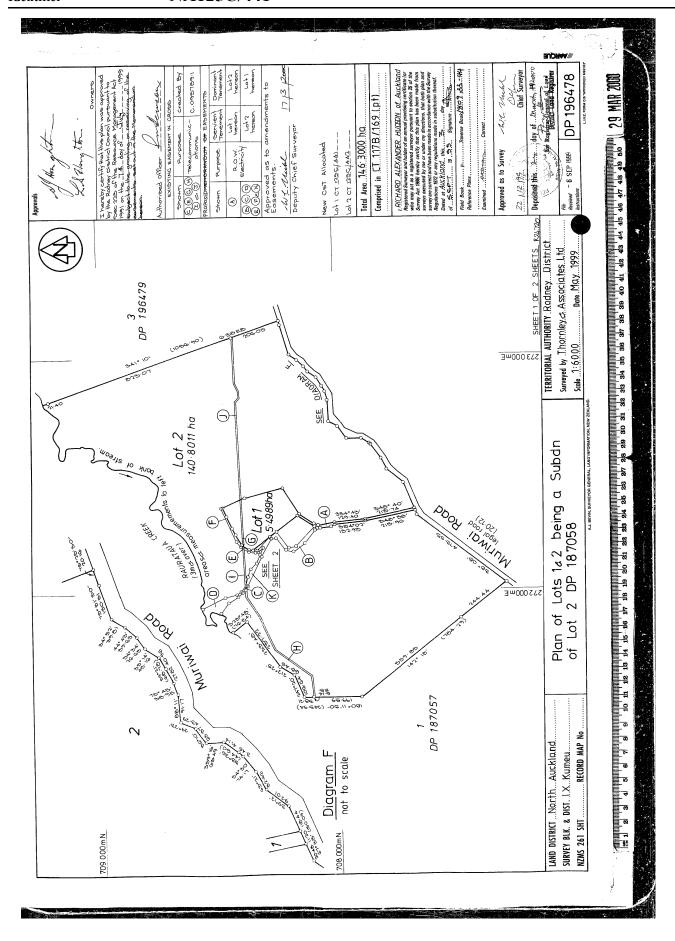
Registered Owners

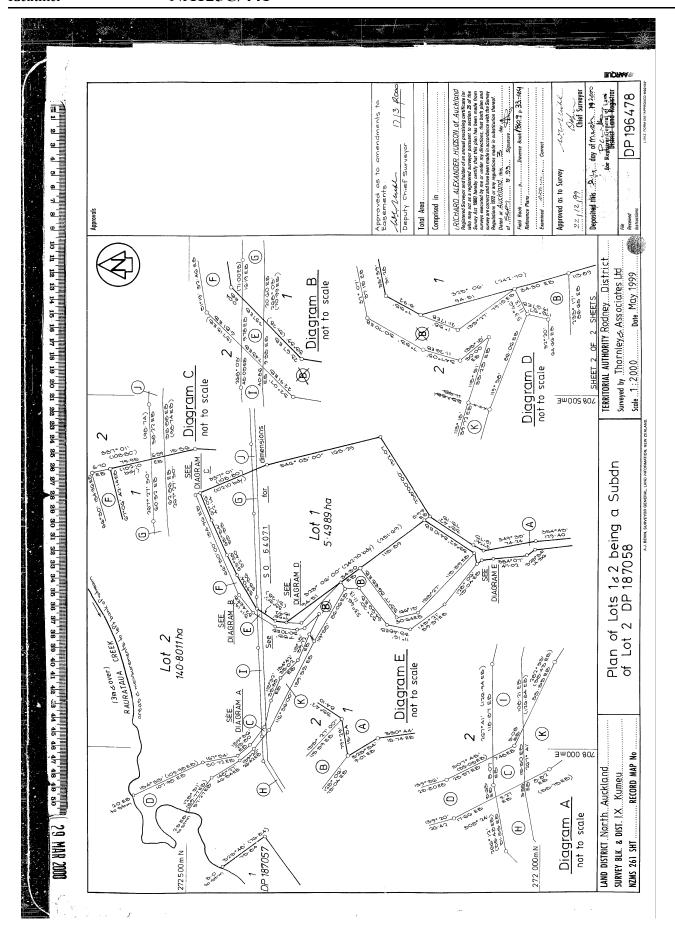
The Bears Home Company Limited


Interests

D490528.3 Consent Notice pursuant to Section 221(1) Resource Management Act 1991 - 24.3.2000 at 9.53 am Subject to a right of way and an electricity over part marked A on DP 196478 specified in Easement Certificate D531360.1 - 10.8.2000 at 11.22 am

Appurtenant hereto is an electricity right specified in Easement Certificate D531360.2 - 10.8.2000 at 11.22 am









Search Copy



Identifier NA125C/442

Land Registration District North Auckland

Date Issued 24 March 2000

Prior References NA117B/169

Estate Fee Simple

Area 140.8011 hectares more or less
Legal Description Lot 2 Deposited Plan 196478

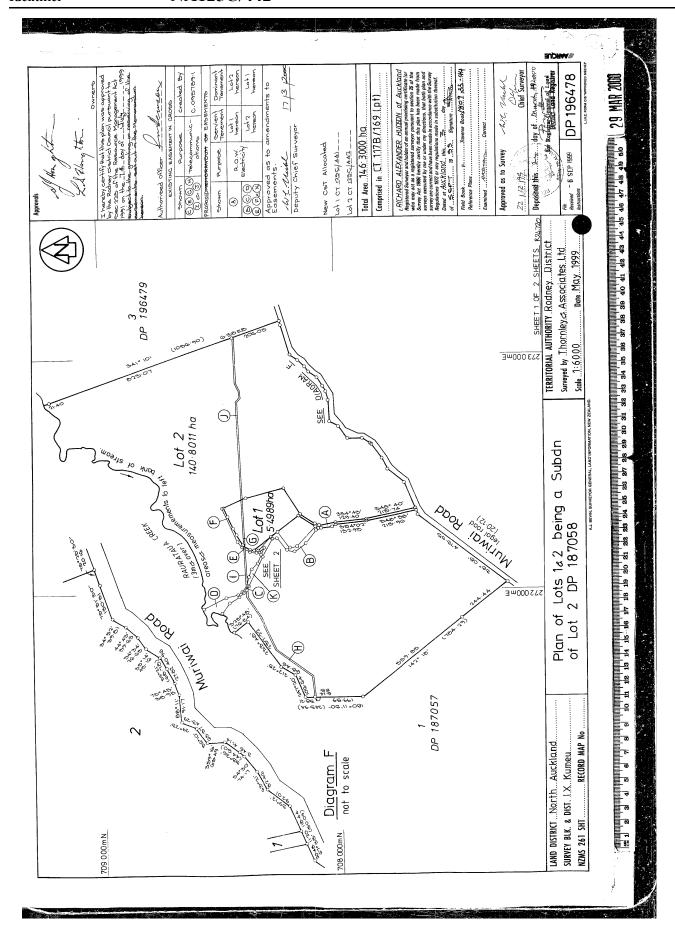
Registered Owners

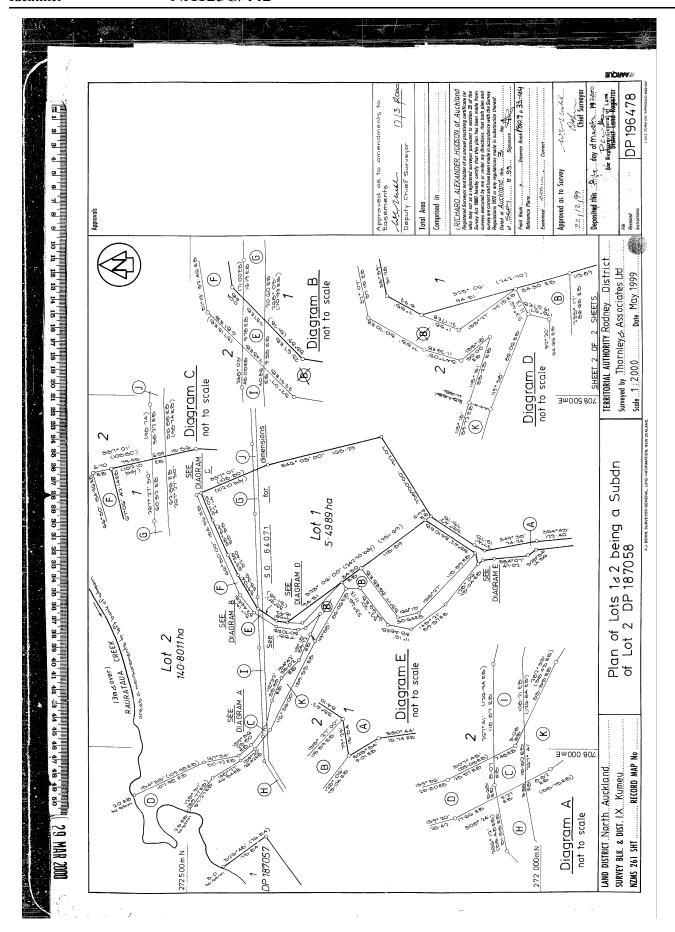
The Bears Home Company Limited


Interests

Appurtenant hereto is a right of way and an electricity right specified in Easement Certificate D531360.1 - 10.8.2000 at 11.22 am

Subject to an electricity right over part marked B on DP 196478 specified in Easement Certificate D531360.2 - 10.8.2000 at 11.22 am













Identifier NA125C/443

Land Registration District North Auckland

Date Issued 14 September 2001

Prior References

NA117C/588 NA1390/91 NA713/204

Estate Fee Simple

Area 64.9045 hectares more or less

Legal Description Lot 3 Deposited Plan 196479 and Section 3

Survey Office Plan 41485

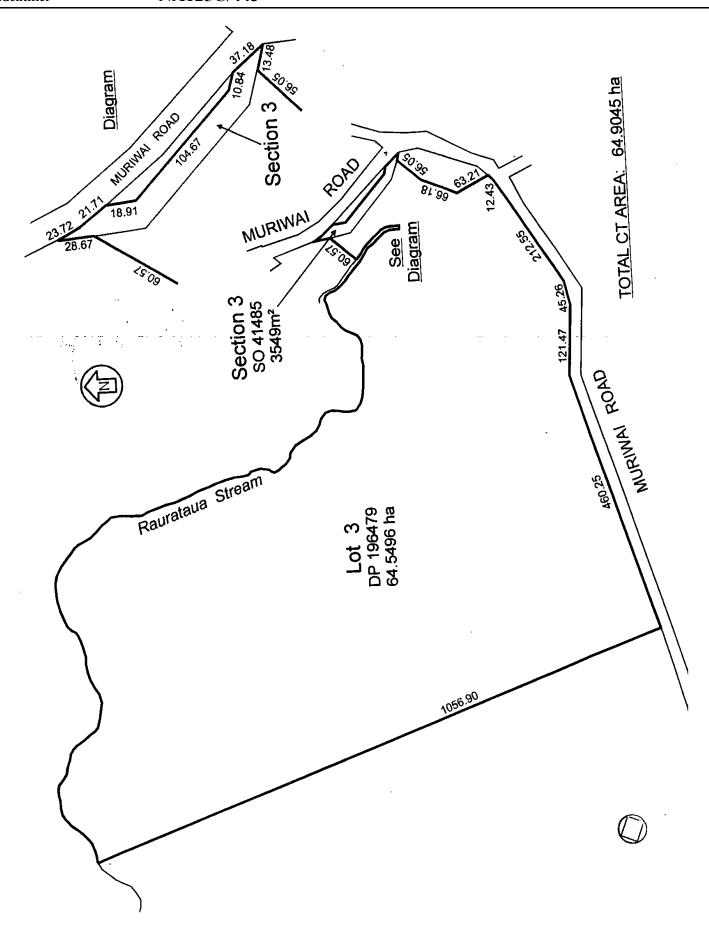
Registered Owners

The Bears Home Company Limited

Interests

Fencing Agreement in Transfer 17719 (affects part formerly CT NA1390/91)

D640531.2 Consent Notice pursuant to Section 221(1) Resource Management Act 1991 - 14.9.2001 at 3.06 pm





Search Copy



Identifier NA134D/135

Land Registration District North Auckland

Date Issued 13 February 2001

Prior References NA117B/169

Estate Fee Simple

Area 1.1919 hectares more or less

Legal Description Lot 1 Deposited Plan 191137 and Section 1

Survey Office Plan 69201

Registered Owners

The Bears Home Company Limited

Interests

